

Day One: Lawrence and Gabriel's Gully

You haven't seen the South until you've seen Lawrence. Lawrence is the site of one of the world's largest and fastest ever gold rushes.

Additional Itinerary: Clutha Gold Cycling and Walking Trail The best way to truly soak up the rich heritage is to get out and about on the Clutha Gold Cycling and Walking Trail. You can start (or finish) the trail in Lawrence.

Day Two: Tuapeka Mouth, Kaka Point and Nugget Point

Don't miss a trip on Clutha's free ferry, the Tuapeka Punt powered by the flow of the mighty Clutha River. Kaka Point and Nugget Point - a picturesque seaside village at the Northern edge of The Catlins, famous for its surfing and spectacular scenery.

Day Three: The Catlins - Owaka and Surrounds

Cannibal and Surat Bay are renowned as some of the best places to see sea lions in The Catlins. Lush rainforest, spectacular valleys, white sandy beaches and a large tidal lake surround Catlins biggest town, Owaka.

Day Four: The Catlins - Papatowai to Curio Bay

Papatowai - enjoy the small settlement where forest meets the sea. En route to Curio Bay, don't miss Florence Hill Lookout, Cathedral Caves (seasonal), and McLean Falls

View the full itinerary at CluthaNZ.com/Stayawhile



Balclutha

- 01 Blair Athol Walkway Walk the banks of the Clutha **River** | 1 hr 30 return | Easy
- **02** Sesquicentennial Track, Inch Clutha Coastal walk 1 hr 30 return | Easy

Lawrence

- Gabriels Gully Interpretation Walk Gold heritage 40 mins - 1 hr loop | Easy
- Clutha Gold Cycling and Walking Trail see below

CLUTHA GOLD Cycling & Walking Trail

Top 10 - Must Do!



Cross the mighty Clutha River on the **Punt at** Tuapeka Mouth, Clutha's free ferry



Cycle or walk the **Clutha Gold Cycling and Walking Trail**, on of New Zealand's Great Rides

Soak in the panoramic views from Nugget Point Lighthouse for sunrise or sunset

Take a walk around **Sinclair** Wetlands, internationally recognised as a nature haven

Learn about the gold mining history, and walk the interperative track at Gabriels Gully, Lawrence

8



Go on a waterfall hunt through The Catlins - highlights include Purakaunui Falls and McLean Falls

Visit one of the world's largest sea cave complexes Cathedral Caves. The Catlins

Fish in the Clutha River, one of the lakes or try your luck surf casting

Visit a local **museum**, and soak up the local history from across the Clutha District - see map 🟦

Tee off at one of Clutha's many **golf courses** · see map 🛒

There are so many wonderful activities in Clutha; we have picked a select few to feature. For more information about other available activities, or to find out if walks are open due to weather conditions or tides, contact one of our information centres or visit CluthaNZ.com

The Catlins

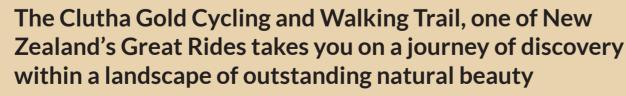
- 05 Nugget Point Lighthouse Dramatic coastal views 40 min return | Easy
- Roaring Bay Yellow-eyed penguins viewing hide 20 min return | Easy
- Tunnel Hill World's southernmost railway tunnel 20 min return | Easy
- Pūrākaunui Falls Most photographed waterfall 20 min return | Easy
- **09** Lake Wilkie Reflective and peaceful peat lake
- 30 min return | Easy **10** Matai Falls and Rail Trail - Follow the old railway line
- 30 min return and Rail Trail 1 hr return | Easy **11** Cathedral Caves - Descent through forest to sea caves
- 1 hr return | Moderate | Seasonal restrictions | \$ Visit cathedralcaves.co.nz
- 12 McLean Falls 22m waterfall
- 40 min return | Easy
- **13** Catlins River-Wisp Loop Track Forest lined river walk Two 12km routes | Advanced | 1-2 days (no huts)

Tapanui | West Otago

- 14 Whisky Gully Walk through ferns and beech trees 15 min loop | Easy | Suitable for all ages Black Gully Track - To the tops of Blue Mountains
- 5 hr return | Advanced | Marked route to tops
- Blue Mountain Walk Black Gully to Whisky Gully 6-8 hr | Advanced | Camping available at Black Gully

Milton. Waihola and Surrounds

- **17** Bull Creek Bush walk to a scenic reserve 40 min return | Easy - moderate
- **18** McNally Track Open country hike
- 3 hr return | Moderate Taieri Millenium Track - Follow the Taieri River 4-5 hr return | Moderate
- 20 Sinclair Wetlands Wildlife haven Several kilometres of easy well-maintained tracks



Ride or walk alongside the powerful Clutha (Mata-au) River through a fertile valley, secluded gorge and into lush green farmland.

Open all year round, this 73 kilometre Grade 2 (easy) trail passes through four settlements along the way - Roxburgh, Millers Flat, Beaumont and Lawrence.

The extension of the trail from Lawrence to Waihola is well underway. The new section of the Great Ride will expand the current 73km track to a total of 136km, from Lawrence to Waihola, via Milton.

For more information, visit cluthagold.co.nz



The Clutha Gold Cycling and Walking Trail, one of New Zealand's Great Rides takes you through rolling hills and along the Clutha River.

There are wonderful walks with panoramic views in the Blue Mountains near Tapanui.

nearby.





Welcome to Clutha

Take a journey off the beaten track to this amazing area, which celebrates nature and history!

The Catlins is home to spectacular waterfalls, beautiful beaches, wonderful wildlife and lush rainforest.

Visit our natural wonders such as the iconic Nugget Point or Cathedral Caves. Watch sea lions bathing in the sun.

Soak up the rich heritage in the lovely town of Lawrence, where one of The World's largest gold rushes took place.

New Zealand's most inland tidal lake at Waihola can be found in Clutha, with Sinclair Wetlands and Taieri Mouth

Lying between Dunedin and Invercargill on the popular Southern Scenic Route, we welcome you to the Clutha District.

CluthaNZ.com

lutha

CluthaNZ.com

Instagram @CluthaNZ Facebook f/CluthaNewZealand YouTube CluthaNZ Visit CluthaNZ.com

🕜 SITE

Wildlife

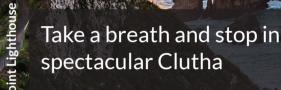
Clutha i-SITE Visitor Information Centre Phone 03 418 0388 Email clutha.vin@cluthadc.govt.nz 1 John Street, Balclutha

See map for list of information centres





Surat Bay, The Catlins



Book your visit at CluthaNZ.com





From eco cottages and farm stays to holiday homes and coastal camping - Clutha accommodation has it all!

Book your accommodation online at CluthaNZ.com

Camping in Clutha? There are some great places to stay in Clutha and we welcome responsible campers who are prepared to look after our unique and natural environment. Camping is permitted in any designated camping ground for all types of camping.

Waste disposal in The Catlins - Please take all rubbish away with you, carry out what you carry in. Rubbish disposal points are at Kaka Point. Owaka and Papatowai. Recycling is available at Owaka.



Earthlore Nature Tours and Activities



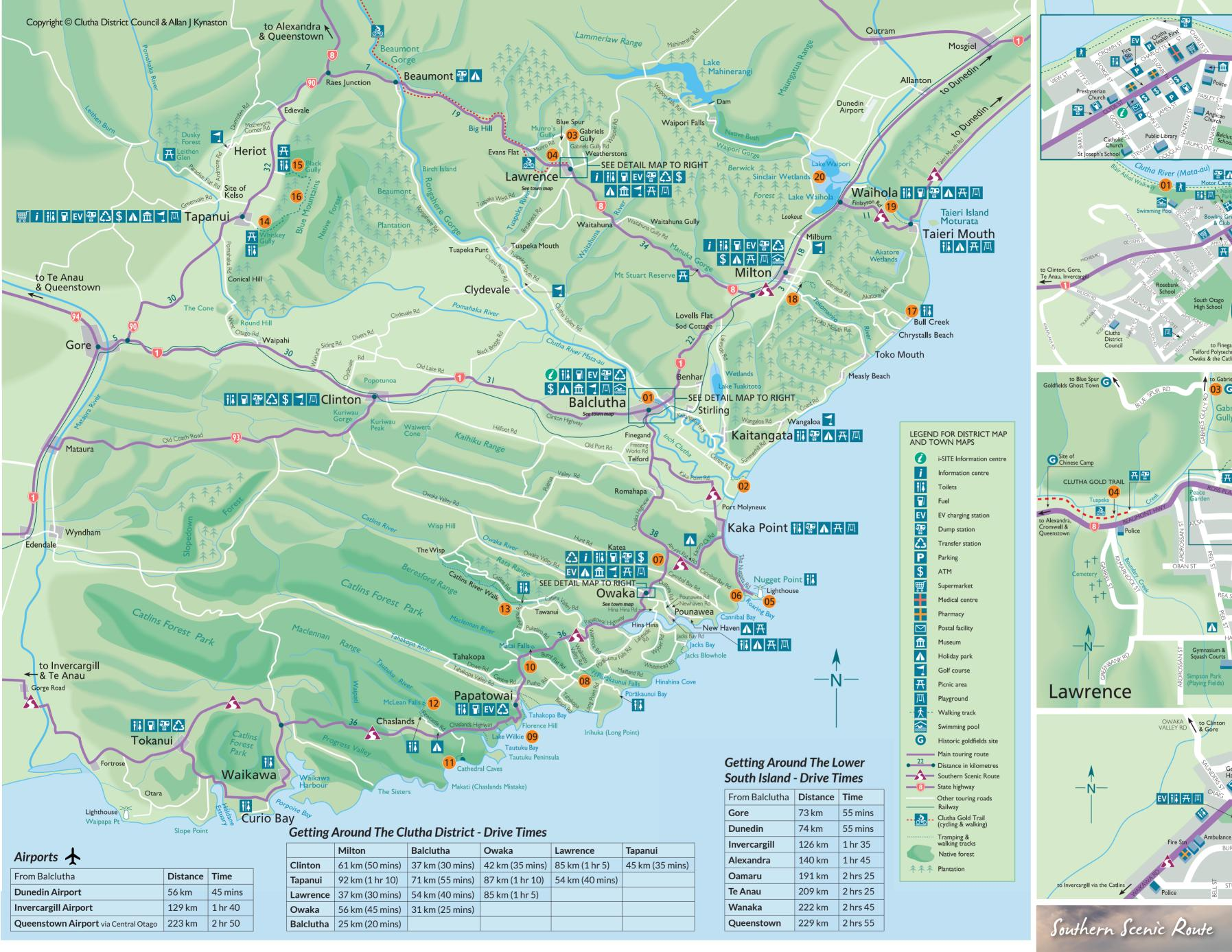
IT'S THE REAL DEAL. Clutha is home to the world's rarest penguins the 'yellow eyed", and the world's smallest the "little blue", the planet's most endangered sea lions and the

- Sea Lions and Fur Seals Talk quietly and move slowly when nearby – do not disturb them, give them space of at least 20m Best viewing sites: Nugget Point, Surat Bay, Cannibal Bay and Curio Bay
- Yellow-Eyed Penguins They are shy and easily stressed – do not disturb them, stay out of sight, at least 50m away. Best viewing site: Roaring Bay
- Always respect signage regarding dogs

smallest dolphins!

- Sellview Wetlands, Lawrence

ľЦ TIAKINEWZEALAND.COM | #TIAKIPROMISE **OFFICIAL VISITOR MAP - CLUTHA NZ**



Information Centres

Call into one of our local Visitor Information Centres - they have a wealth of knowledge on local activities throughout the Clutha District, as well as accommodation bookings, dining options and more.

Clutha i-SITE Visitor Information Centre 1 John Street, Balclutha 03 418 0388 clutha.vin@cluthadc.govt.nz **Catlins Information Centre** 10 Campbell Street, Owaka 03 415 8371 catlinsinfo@cluthadc.govt.nz Milton Information Centre 53 Union Street, Milton 03 417 7480 miltoninfo@xtra.co.nz Lawrence Information Centre 17 Ross Place, Lawrence 03 485 9222 info@lawrence.nz

to Clydevale, Lawrence & Central Otag **₽ 1**1 7 to Stirling a (Koau Branch) Inch Clutha Balclutha G To Wethe Goldfields Ghost Tov to Gabriels Gully Historic Goldfields Site Gymkhana & Rodeo Grounds Gabriels f Cour: Gully **G** -> To Dunedi Lake Mahinerang & Waipo - 🟌 -**Historic Buildings** A Former Courthouse 186 A St B Former Post Office 1866 C Former County Office 1878 Former Presbyterian Church St Patrick's Pres ner St Patrick's School 18 Methodist Church 1873 H Anglican Sunday School 1882 i info Centre LISMORE IONA ST REA S CANNA S Lawrence Area School to Milton, I & Balcluth to Kaka Point, Balclutha, Milton and Dunedin ▲ 🐨 Λ × i 血 Library & M ₩**↓** \\ Community Centre & Hall KEATOA TO to Owaka Golf Course, Hinahina, Jacks Bay, Pounawea & Newhaven Owaka



This journey is a 610 kilometres touring route through Southern New Zealand. An array of natural and cultural attractions laid out one after the other – wildlife viewing, short walks, biking, fishing, hunting, boating, camping, tramping and caving – making it an ideal drive for those with time to explore.

Alternative inland roads provide a more direct path between the main centres, however the Southern Scenic Route is a journey that allows access to deserted beaches, lush rainforest, pristine lakes and stunning mountain vistas.

www.southernscenicroute.co.nz

The Catlins Area School

Tapanui Information Centre 1 Suffolk Street, Tapanui 03 204 8306 tapanui.info@cluthadc.govt.nz